A Point-Source Method of Estimating Evapotranspiration along the San Timoteo Riparian Corridor

> Chris Garrett, P.HGW. SWCA Environmental Consultants







San Timoteo Creek

- Incised stream channel, up to ¹/₂-mile wide
- Discharge of tertiary effluent began in 1987
- Currently 3 MGD
- Supports a 3-4 mile stretch of dense riparian vegetation. Approximately 170 acres of primarily cottonwood, willow, and mulefat







T&E Species

- Variety of Threatened & Endangered Species
 - Least Bell's Vireo
 - Southwestern Willow Flycatcher
- Regulatory framework
 - NEPA (nexus from EPA funding)
 - CEQA



Project Approach

- Effluent discharge will be halted and replaced with imported groundwater
- Into the future, habitat will be monitored and water increased as needed
- However, a baseline discharge amount needed to complete NEPA/CEQA



How much water should be discharged initally?

• Ideal solution would be to construct a water balance of the shallow aquifer system

- Too many unknowns
- Time was of the essence

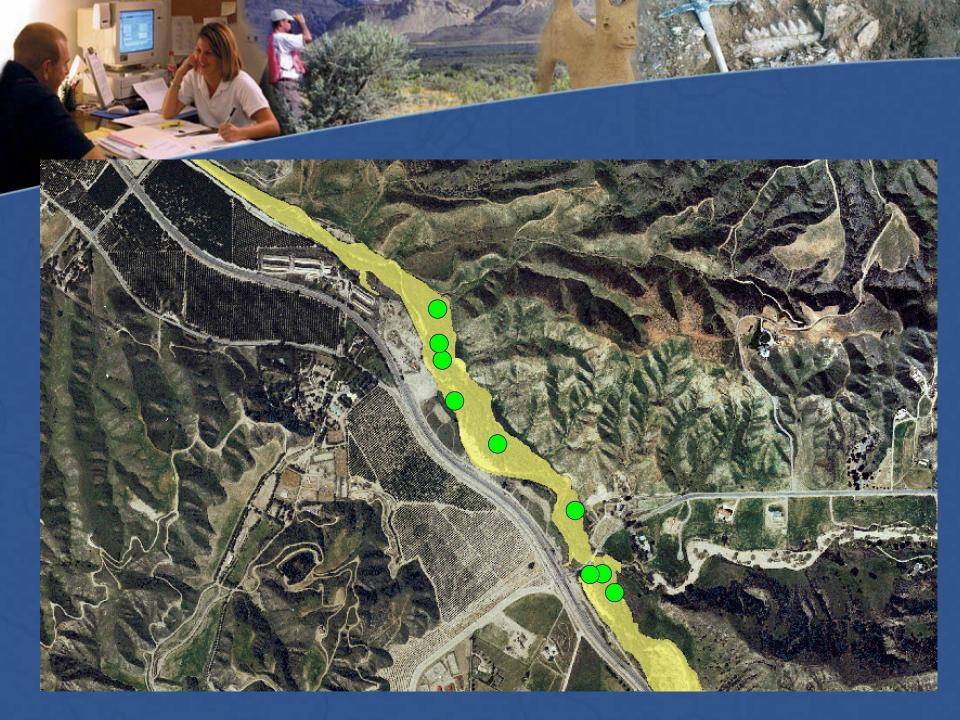
• Backup plan: how much water is used directly by evapotranspiration?



Transpiration Well Method

- Install shallow piezometers or wells
 - 9 installed along a 1-mile stretch of Creek
- Monitor water level fluctuations in the shallow aquifer
 - Water levels measured every 15 minutes throughout the 2004 growing season





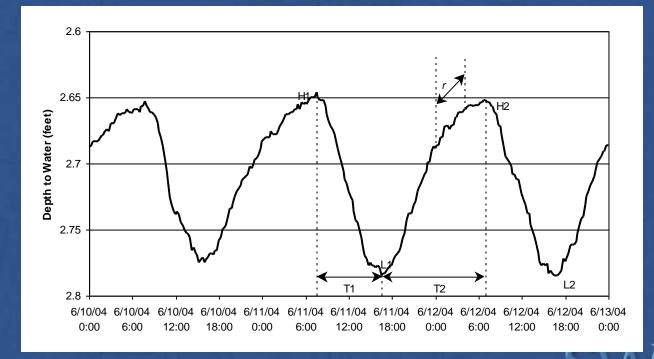
The Theory

- An old idea first proposed by White (1932)
- More thoroughly investigated by Bowie and Kam (1968)
- Unused in favor of remote sensing and mass balance approaches



The Theory

• Typical hydrograph shows diurnal fluctuation



ENVIRONMENTAL CONSULTANTS

The Theory

- The amount of water level decline during the daylight hours represents:
 - Water lost to evapotranspiration, minus
 - Natural recharge of the aquifer
- The amount of water level recovery during the nighttime hours represents:
 - Natural recharge of the aquifer
- Estimated accuracy of 20%



Results

- Each piezometer represents an independent point estimates of evapotranspiration rate (in feet/day)
- Multiplied by area of vegetation yields a volumetric water use (in acre-feet/day)
- Offers great detail on seasonal water use

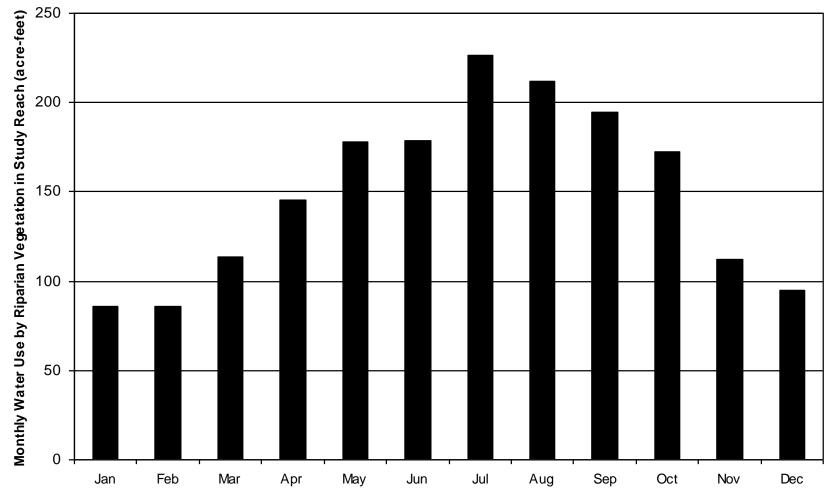


Results

- Total water use for San Timoteo Creek calculated as 1,800 acre-feet per year
- Average of 1.6 MGD (compared to 3.0 MGD effluent discharge)
- Peak of 2.4 MGD in July







Lessons Learned

• A viable technique, but better if supported by other independent techniques.

• Soil data is key! Needed better data.

• Careful selection of project area required.

